H3BC H3BA 10682.5 10682.5

ROOF PLAN
Scale: 1:50

FOR DETAILS OF ALL BATHROOMS AND KITCHENS, REFER TO DSQ DESIGN LAYOUTS, DE-TAILS AND SPECIFICATIONS

FOR DETAILS OF ALL STAIRS AND BALUSTRADES, REFER TO DSQ DESIGN LAYOUTS, DE-TAILS AND SPECIFICATIONS

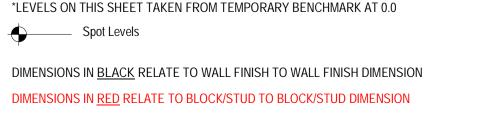
SKIRTING BOARDS TO BE PROVIDED THROUGHOUT THE PROJECT, UNLESS IDENTIFIED ALTERNATIVELY. FOR DETAILS REFER TO QI ADVANCED OUTLINE SPECIFICATION

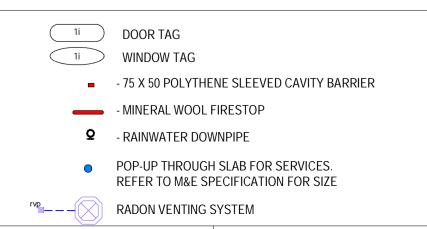
SERVICES PENETRATIONS AND ROUTES ARE NOT TO COMPROMISE THE FIRE OR ACOUS-TIC RATING OF WALLS OR FLOORS

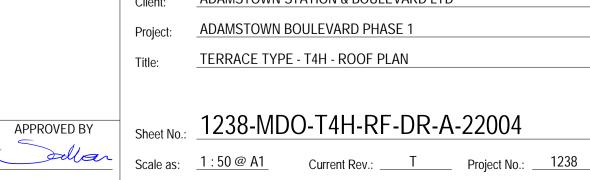
REV	DATE	DESCRIPTION	BY
T	11/04/2023	Issued for Tender	LS
		DIMENSIONS ONLY NOTIFY THE ARCHITECTS OF ANY DISCREPENCIES ON THE DRAWING PRIOR TO WORK PROCEEDING THIS DRAWING IS COPYRIGHT OF MCCAULEY DAYE O'CONNELL A	

*PLEASE REFER TO SITE PLAN FOR GROUND FLOOR LEVELS AND NORTH POINT LOCATION *LEVELS ON THIS SHEET TAKEN FROM TEMPORARY BENCHMARK AT 0.0 Spot Levels

FOR DETAILS OF ALL BATHROOMS/KITCHENS, REFER TO DSQ DESIGN AND SPECIFICATION







18/08/2022 12:41:24



ADAMSTOWN STATION & BOULEVARD LTD ADAMSTOWN BOULEVARD PHASE 1 TERRACE TYPE - T4H - ROOF PLAN

MC CAULEY DAYE O'CONNELL ARCHITECTS Sheet No.: 1238-MDO-T4H-RF-DR-A-22004 11 Merrion Square, Dublin 2, Ireland

info@mdo.ie | www.mdo.ie

Telephone: +353 (0)1 400 4171

C:\Users\jmcgrath\Documents\1238-MDO-T4H-XX-M3-A-00001_jmcgrathJEJZD.rvt

STATION ROAD