

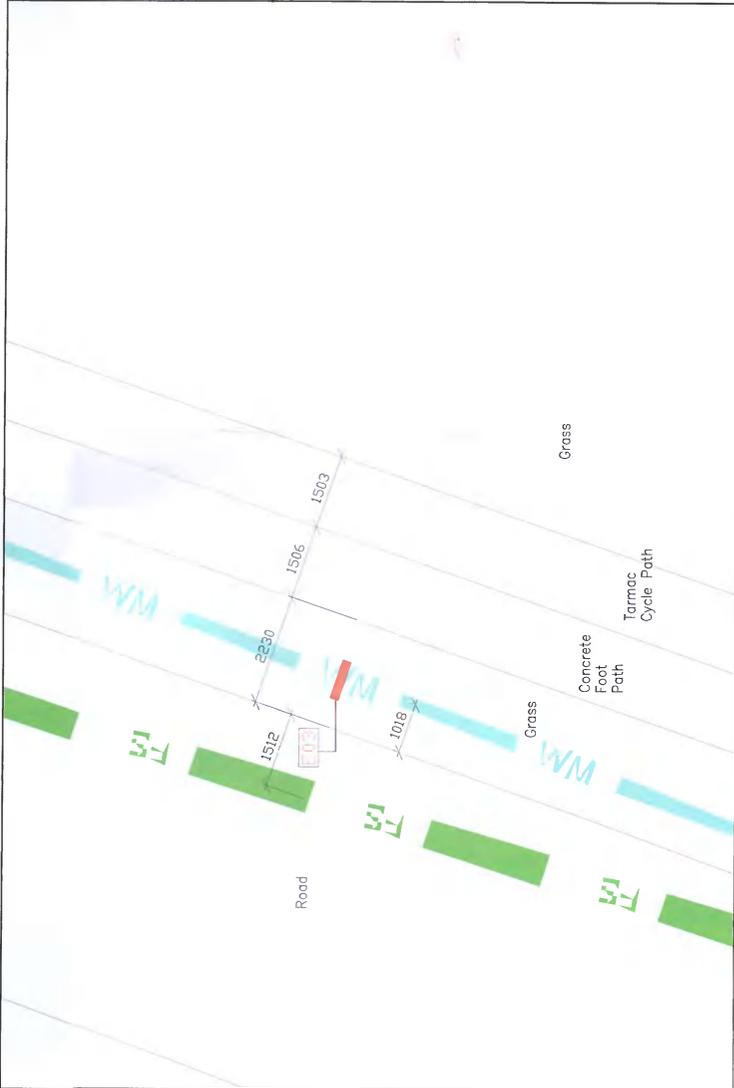


PFIZER GRANGE CASTLE,  
GRANGE CASTLE BUSINESS PARK,  
CLONDAKPIN,  
DUBLIN 22,  
IRELAND.

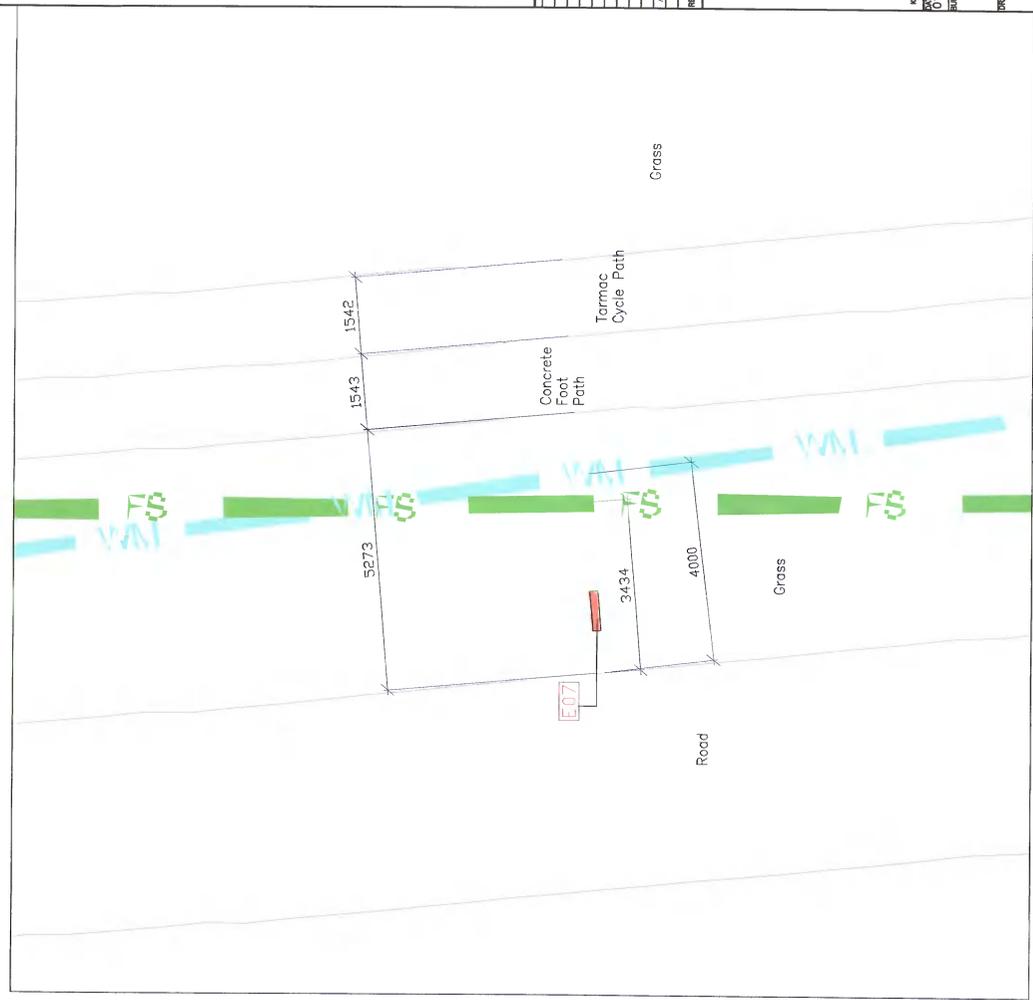
NOTES: THIS DRAWING HAS NOT BEEN APPROVED BY THE  
COUNCIL. THE COUNCIL HAS THE RIGHT TO REFUSE TO  
ISSUE A PERMIT FOR THE WORKS SHOWN ON THIS DRAWING  
AND TO WITHDRAW THE PERMIT AT ANY TIME. THE COUNCIL  
HAS THE RIGHT TO REQUIRE THE WORKS TO BE COMPLETED  
WITHIN A SPECIFIED TIME FRAME. THE COUNCIL HAS THE  
RIGHT TO REQUIRE THE WORKS TO BE COMPLETED WITHIN  
A SPECIFIED TIME FRAME. THE COUNCIL HAS THE RIGHT TO  
REQUIRE THE WORKS TO BE COMPLETED WITHIN A  
SPECIFIED TIME FRAME.



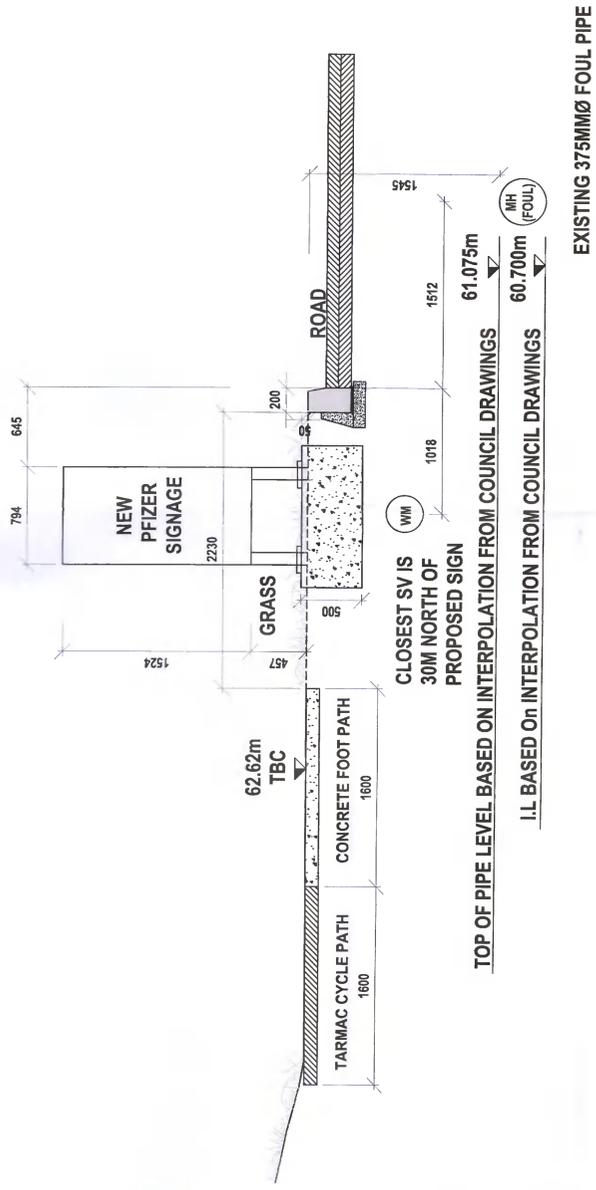
ME A Mectry Associates  
1100-000-3692-21



**E03 - PLAN SHOWING DIMENSIONS TO MH/SV**  
SCALE: 1:50 @ A0



**E07 - PLAN SHOWING DIMENSIONS TO MH/SV**  
SCALE: 1:50 @ A0

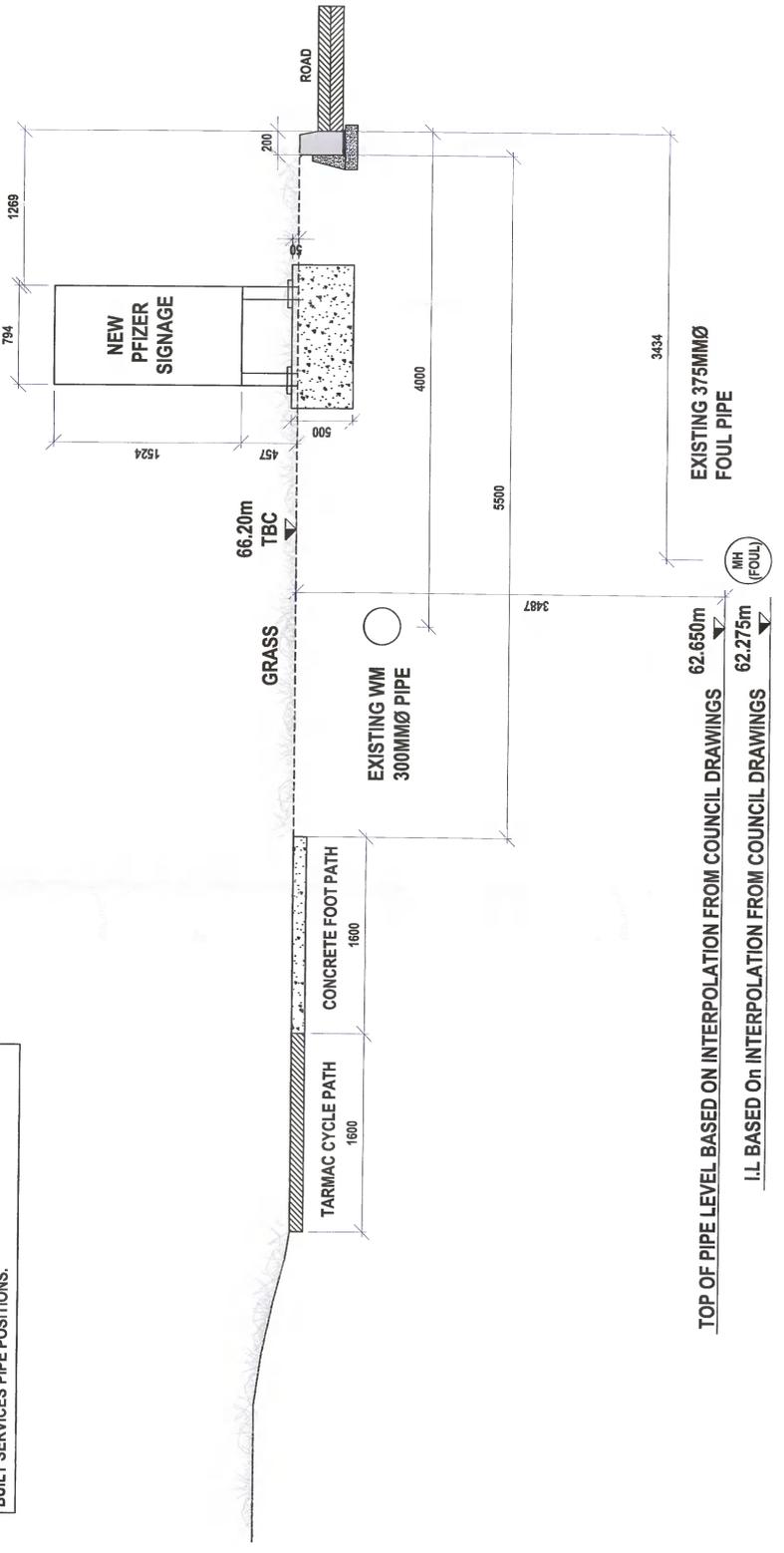


**E03 - SECTION SHOWING E03 DISTANCES TO FOUL/WM SLUICES VALVES**  
SCALE: 1:20 @ A0

NOTE: LOCATION & DEPTH OF WATERMAIN BASED ON COUNCIL DRAWINGS PROVIDED. CAREFUL HAND DIGGING REQUIRED FOR NEW SIGNAGE BASE.

NOTE: DEPTH INFORMATION TO WATERMAIN PIPE NOT PROVIDED ON COUNCIL DRAWINGS.

NOTE: FINAL POSITION OF SIGNS TO BE COORDINATED WITH AS BUILT SERVICES PIPE POSITIONS.



**E07 - SECTION SHOWING DISTANCES FROM E07 TO LINE OF FOUL/WM PIPES&ROAD**  
SCALE: 1:20 @ A0