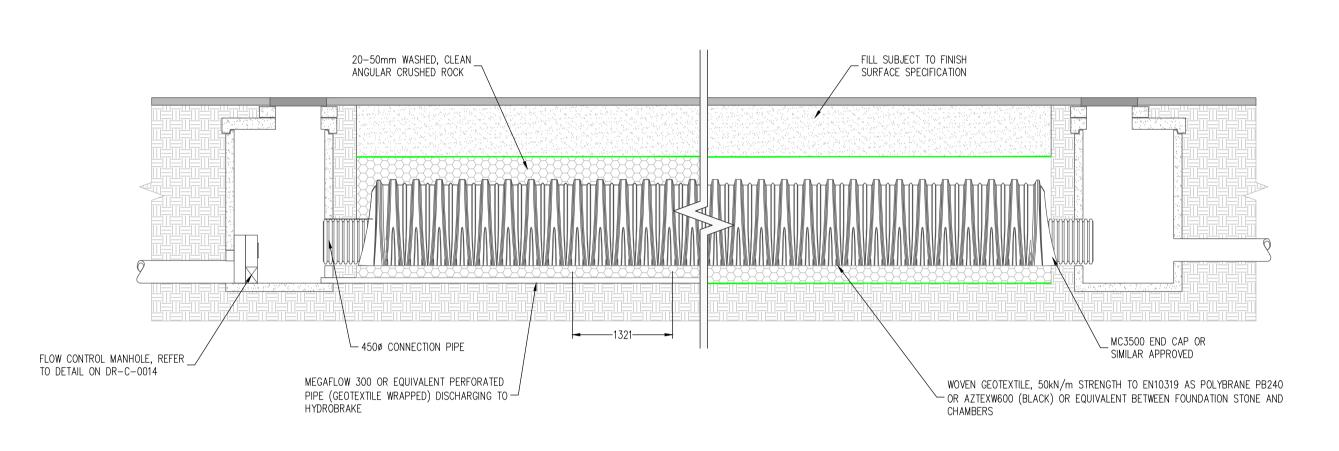
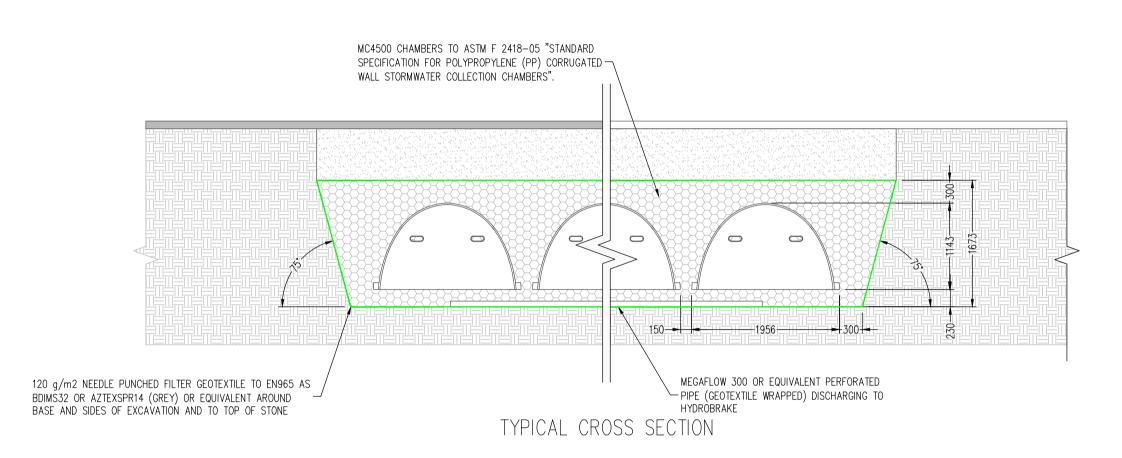
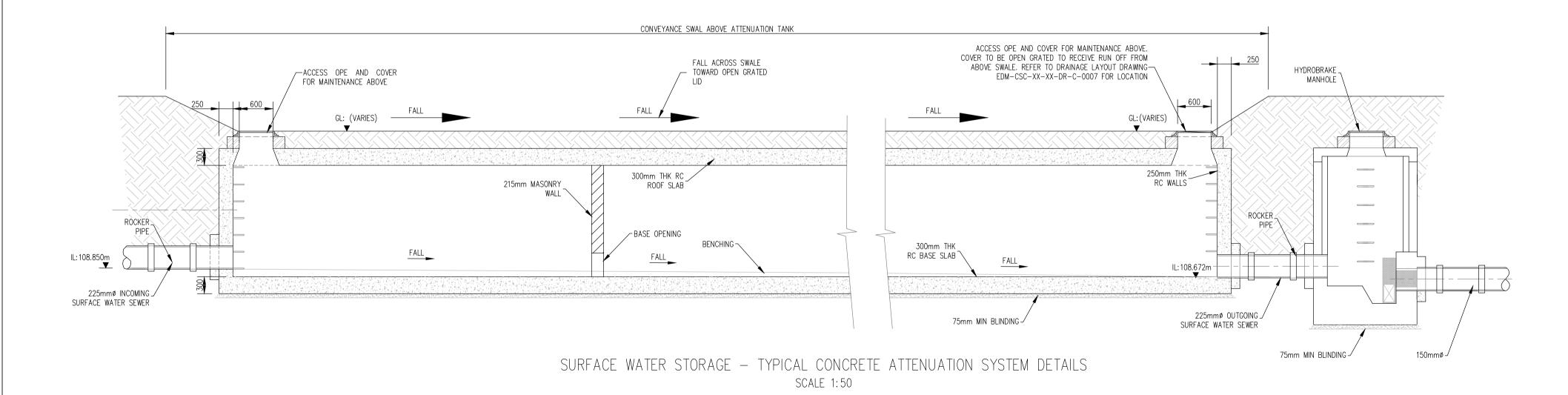


## SURFACE WATER STORAGE - STORMTECH MC-4500 OR EQUIVALENT DETAILS SCALE 1:50





## SURFACE WATER STORAGE — STORMTECH MC-3500 OR EQUIVALENT DETAILS



## PLANNING DRAWING

NOT FOR CONSTRUCTION THIS
DRAWING HAS BEEN ISSUED FOR
INFORMATION PURPOSES ONLY
AND MUST NOT BE USED FOR
CONSTRUCTION UNDER ANY
CIRCUMSTANCES

NOTES
 For setting out refer to Architect's drawings.
 This drawing to be read in conjunction with all other Architectural and Engineering drawings and all other relevant drawings and Specifications.
 DO NOT SCALE THIS DRAWING. Use figured dimensions only.
 No part of this document may be reproduced or transmitted in any form or stored in any retrieval system of any nature without the written permission as copyright holder except as agreed for use on the project for which the document was originally issued.

Ordnance Survey Ireland Licence Number EN 0074022

Day Na	D-t-		D D	Ohled Dec	
Rev. No.	Date	REVISION NOTE	Drn. By	Chkd. By	Architect
P1	03.03.2022	ISSUED FOR PLANNING STAGE 3	DD	OS	Project
					i rojoot
					Title
					Dwg. No.
					Date
					Nov. 2020
					Nov 2020

Architect	JFOC Architects							
Project	Edmondstown Lands							
Title	Typical Attenuation Details Details							
Dwg. No.	EDM-CSC-GF-XX-DR-C-0017							
Date	Drn by	Chkd by	Aprvd by	Scale	Revision			
Nov 2020	PJC	RFM	os	1:50 @ A1	∣P1			